# ANNEX C

## VERTICAL AND HORIZONTAL ALIGNMENTS OF THE LPS PIPELINE

 www.erm.com
 Version: 3
 Project No.: 0505354
 Client: The Hongkong Electric Company Limited
 3 February 2021
 Annex C

 P:\Projects\0505354 CLP Power Hong Kong Limited FSRU Pre-con EM&A.RC\02 Deliverables\19 Location Plan\Package C\Rev 3\0505354\_Location
 Annex C

 Plan\_LPS\_Rev\_3.docx
 Plan\_LPS\_Rev\_3.docx
 Plan\_LPS\_Rev\_3.docx
 Plan\_LPS\_Rev\_3.docx

## Attachment 2 – Vertical Alignment of LPS Pipeline

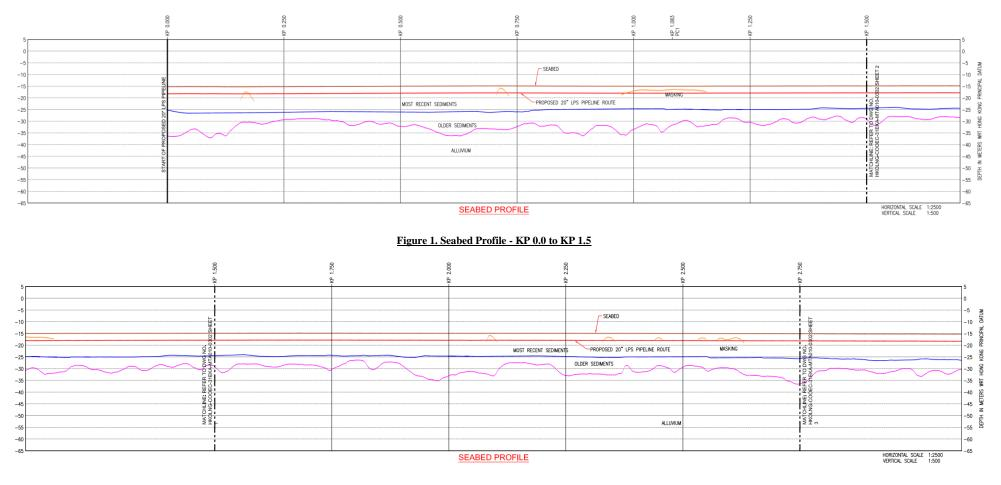
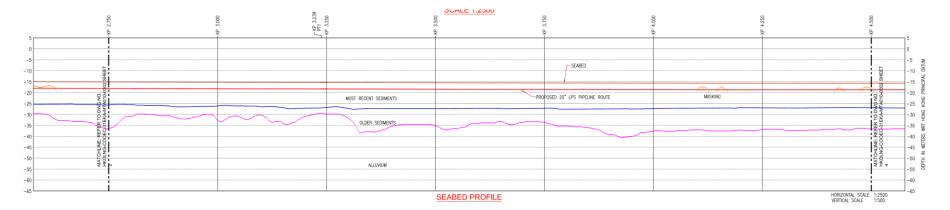


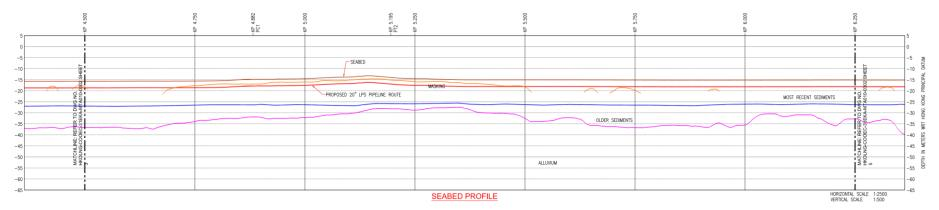
Figure 2. Seabed Profile - KP 1.5 to KP 2.75

### GEOLOGICAL PROFILE

- SEABED
- MASKING
- BASE OF MOST RECENT SEDIMENTS
- BASE OF OLDER SEDIMENTS



## Figure 3. Seabed Profile - KP 2.75 to KP 4.5



## Figure 4. Seabed Profile - KP 4.5 to KP 6.25

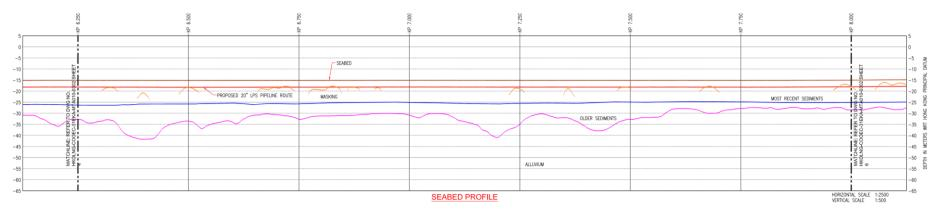
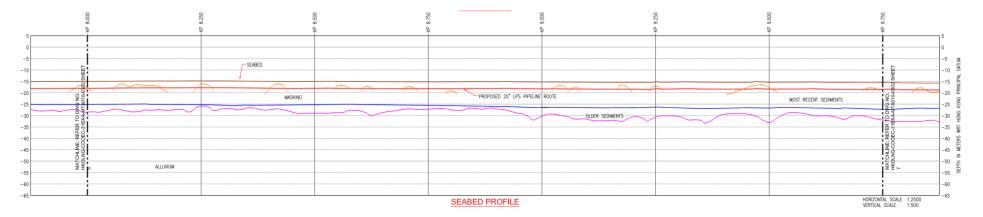
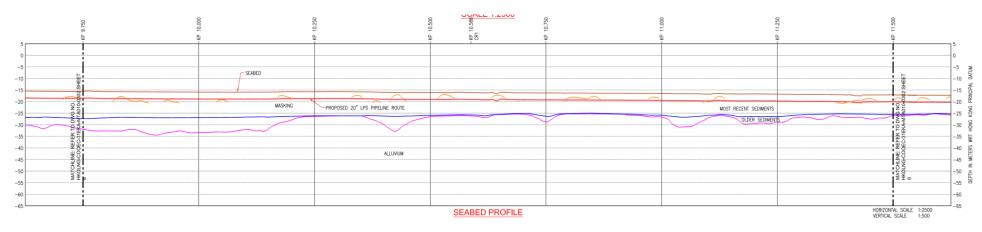


Figure 5. Seabed Profile - KP 6.25 to KP 8.00



### Figure 6. Seabed Profile - KP 8.00 to KP 9.75



## Figure 7. Seabed Profile - KP 9.75 to KP 11.5

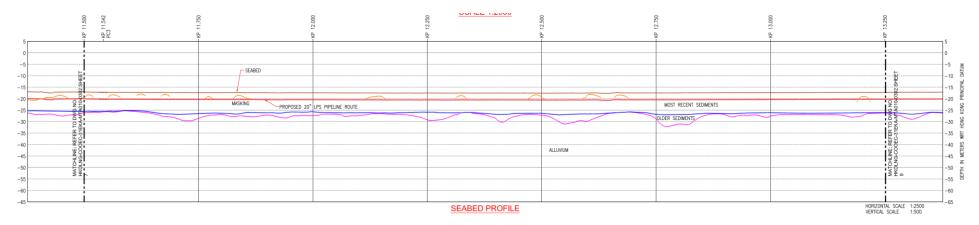
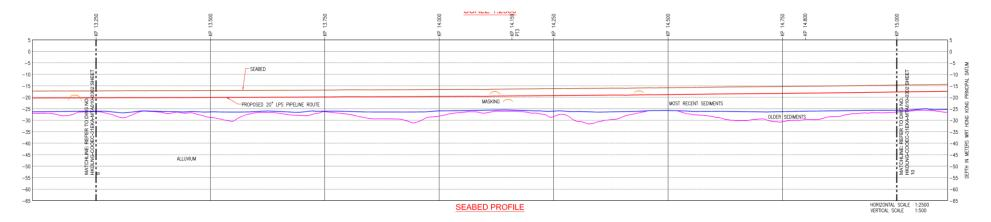
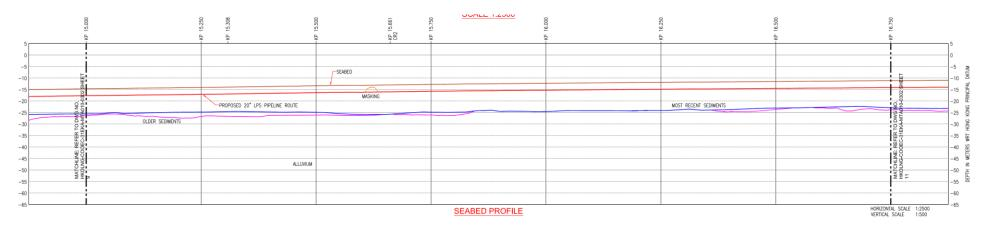


Figure 8. Seabed Profile - KP 11.5 to KP 13.25



## Figure 9. Seabed Profile - KP 13.25 to KP 15.0



### Figure 10. Seabed Profile - KP 15.0 to KP 16.75

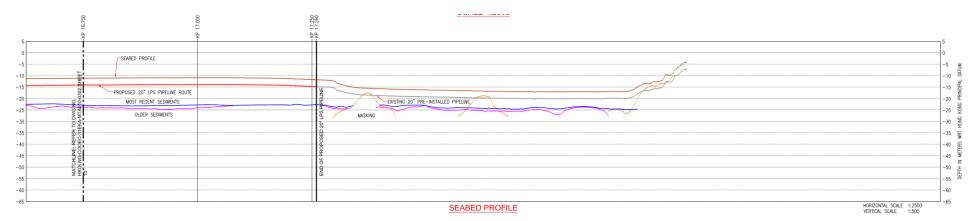


Figure 11. Seabed Profile - KP 16.75 to KP 18.5